
Jonas Morris Townsend [237]


Picture of Jonas in the possession of his great great great grandson John Boreham in Australia





The Castle and St Barrahane's Church 2013

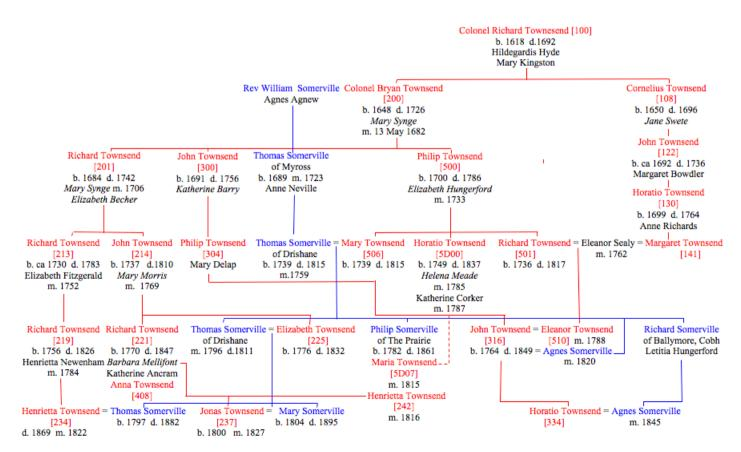




Jonas' Memorial in Wollombi Cememtery



Townsend – Somerville Connections



Extracts from Samuel Lewis' Topographical Dictionary 1837

CASTLETOWNSEND, a village, in the parish of CASTLEHAVEN, East Division of the barony of WEST CARBERY, county of CORK, and province of MUNSTER, 4 1/2 miles (E.) from Skibbereen; containing 901 inhabitants. This village, which derives its name from Castle-Townsend, the seat of Col. Townsend (Colonel John Townsend [230]), is situated on the north side of the harbour of Castlehaven, and consists of one long street, with a shorter one diverging from it, comprising 150 houses, which are mostly small but well built. It contains the custom-house for the port of Baltimore, and is a coast-guard station in the district of Skibbereen, and a constabulary police station. It occupies a gentle declivity, which descends to the bay, and is well adapted for an extensive trade, but has none, except a little in fish. The harbour, which is half a mile wide, is well sheltered, and vessels of 500 tons' burden can anchor within the haven. There is a ferry to the opposite parish of Myross, affording a ready communication with the village of Union-Hall, on the harbour of Glandore. The fine seat of Castle-Townsend was attacked, in 1690, by about 500 Irish troops in the interest of Jas. II., under young O'Driscoll, who were so warmly received by the proprietor and a garrison of 35 men, that in two assaults they lost 40 of their number, with their commander and two other officers. It was attacked again, soon afterwards, by Mac Fineen O'Driscoll, at the head of 400 men, who, having slain five of its garrison of 30 dragoons compelled the rest to surrender. Col. Culliford subsequently retook the castle, after killing ten and capturing five of the Irish garrison. The elegant church of Castlehaven stands on a bold eminence above the village; and the parochial and infants' schools are also situated here. -- See CASTLEHAVEN.

CASTLEHAVEN, a parish, in the East Division of the barony of WEST CARBERY, county of CORK, and province of MUNSTER, 4 1/2 miles (W.) from Skibbereen; containing 5619 inhabitants. This parish, anciently called Glanbarrahane, derived that name from a deep rocky glen dedicated to St. Barrahane, and its modern appellation from the castle that protected the haven. This parish is situated on the harbour of the same name, on the southern coast, and contains 10.421 statute acres, as applotted under the tithe act, and valued at £6336 per annum. About two-thirds of the land are cultivated; the remainder is waste, consisting of high barren rocky ridges, or bog. Cultivation is principally performed by the spade, or the heavy old wooden plough. The harbour is more than half a mile in width, and is very secure and well sheltered: it is adapted for vessels drawing 10 feet of water, which can lie about a quarter of a mile above Reen Head, with the rocks called the Stags in sight. The coast here is bold and picturesque, with several small islands lying off it, the principal of which are Horse Island and one called Blackrock. The Stags are three very conspicuous rocks lying four miles (S. W. 1/2 W.) from the entrance of the harbour; and Toe head is a broad promontory, between which and Gokane point is a small but well sheltered bay. The principal seats are Castle Townsend, the residence of Col. Townsend (Colonel John Townsend [230]); Point House, of R. B. Townsend (Richard Townsend [221]), Esq.; Drishane, of T. Somerville*, Esq.; Smithville, of T. Townsend (Thomas Townsend [319]), Esq.; and Shepperton, of M. Townsend (Jonas Morris Townsend (2221), Esq. The living is a rectory and vicarage, in the diocese of Ross, and in the alternate patronage of the Crown and the Bishop: the tithes amount to £600. The church is a large and very handsome edifice, with a lofty square tower supported by buttresses and crowned with pinnacles: it stands in the demesne of Castle Townsend, and was built in 1827, of hewn fawn-coloured freestone obtained from the quarries on Horse Island, at an expense of £1500, of which £1250 was granted by the late Board of First Fruits, and £250 was contributed by Col. Townsend [230]. There is an elegant glebe-house, standing on a glebe of 15 acres. The male and female parochial schools are in Castle Townsend, and are aided by the rector and Col. Townsend [230]. An infants' school was established there in 1835, and is supported by subscription. There are also four hedge schools and a Sunday school in the parish. The ancient castle, the walls of which are still visible near the mouth of the harbour, was built by the O'Driscolls, and subsequently belonged to the family of Touchet, of which George Touchet, Lord Audley, who had been governor of Utrecht, and was wounded at Kinsale in 1602, was created Earl of Castlehaven, in 1616: this title was enjoyed through five generations, but became extinct in 1777. Not far distant from the castle are the remains of the old church of Glanbarrahane; and near it is a well, dedicated to St. Barrahane, still frequented.

^{*} Somerville connections here at Elizabeth [225], Henrietta [234], **Jonas Morris [237]** - his brother in law, John [316] and Mary [506].